

Lower Gwydir groundwater source

Water level trends

February 2022

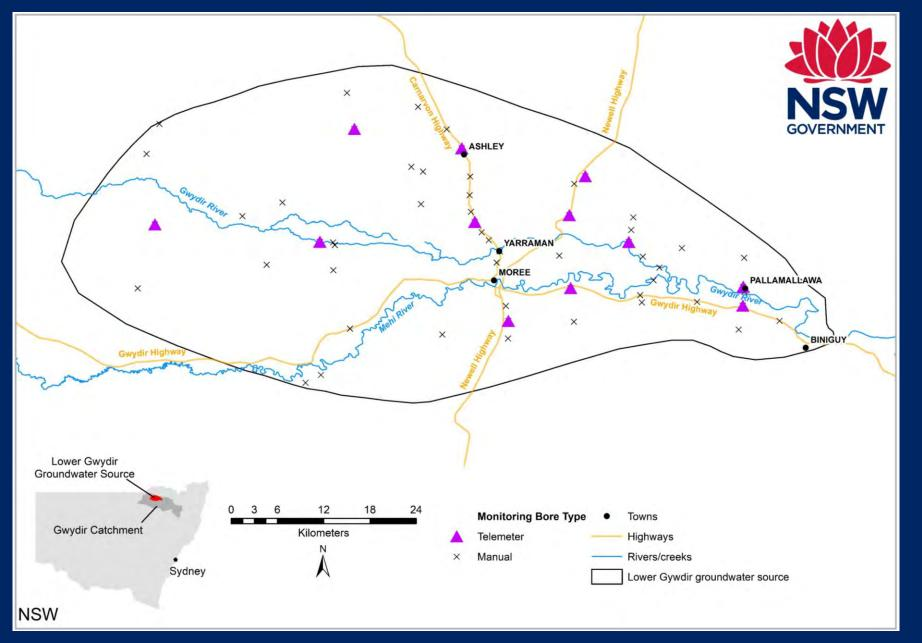


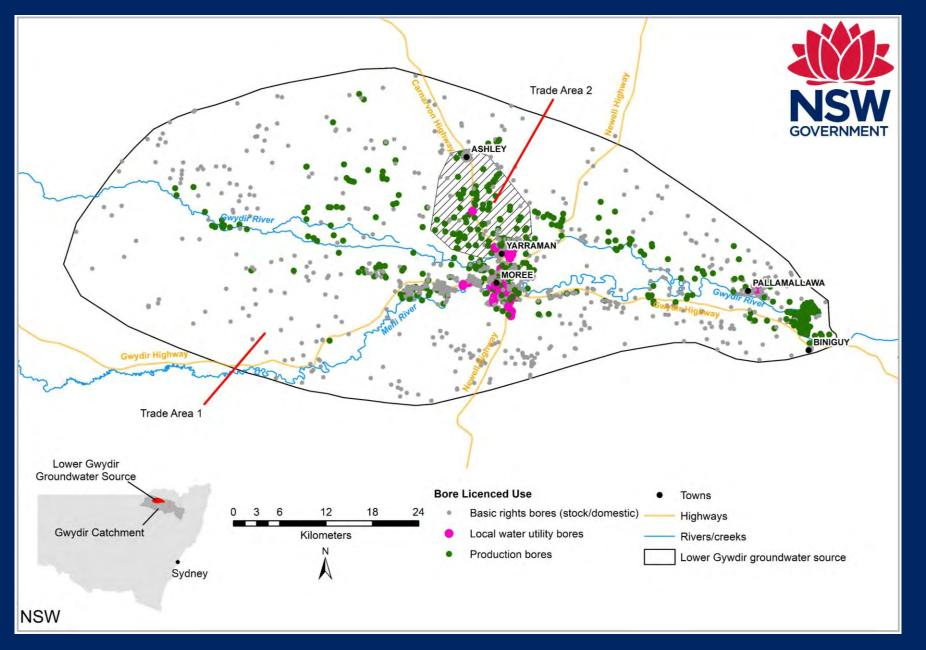
Introduction

- History of declining groundwater levels in the Lower Gwydir Groundwater Source
- In 2008, an area between Moree and Ashley was identified as an area of concern due to cumulative impacts from groundwater extraction on the aquifer
 - two trade management areas were established to assist in the management of temporary groundwater trades
- A water level analysis has been conducted to determine how groundwater levels are responding to current water use and management frameworks

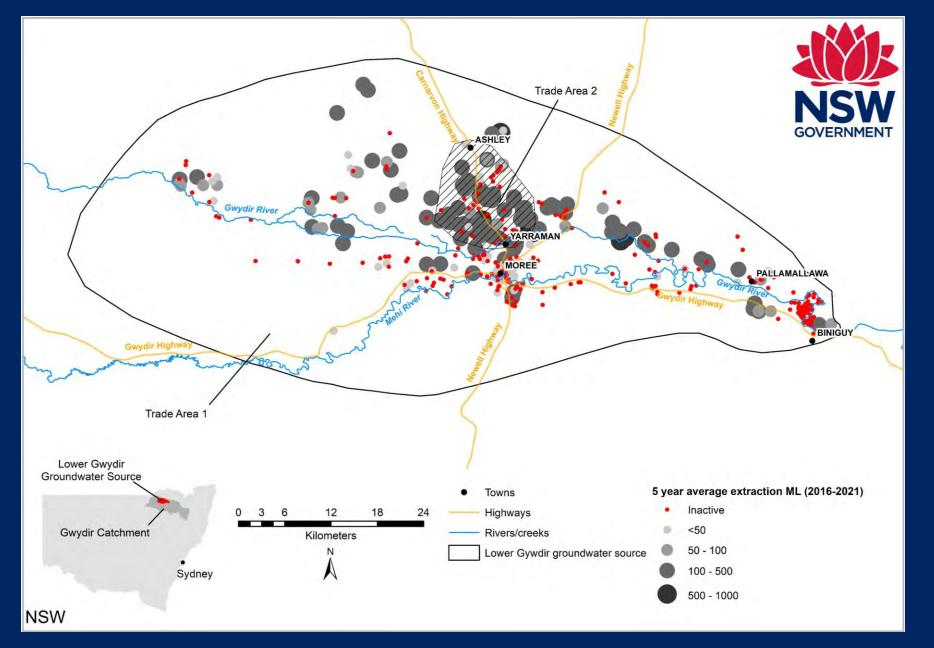


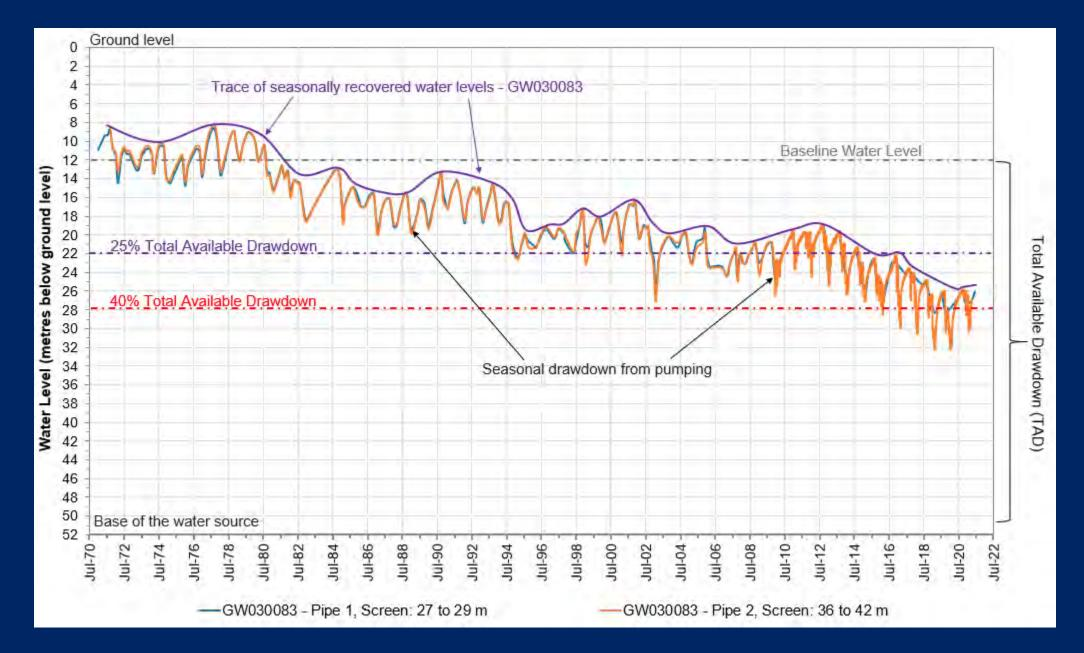
Water level review





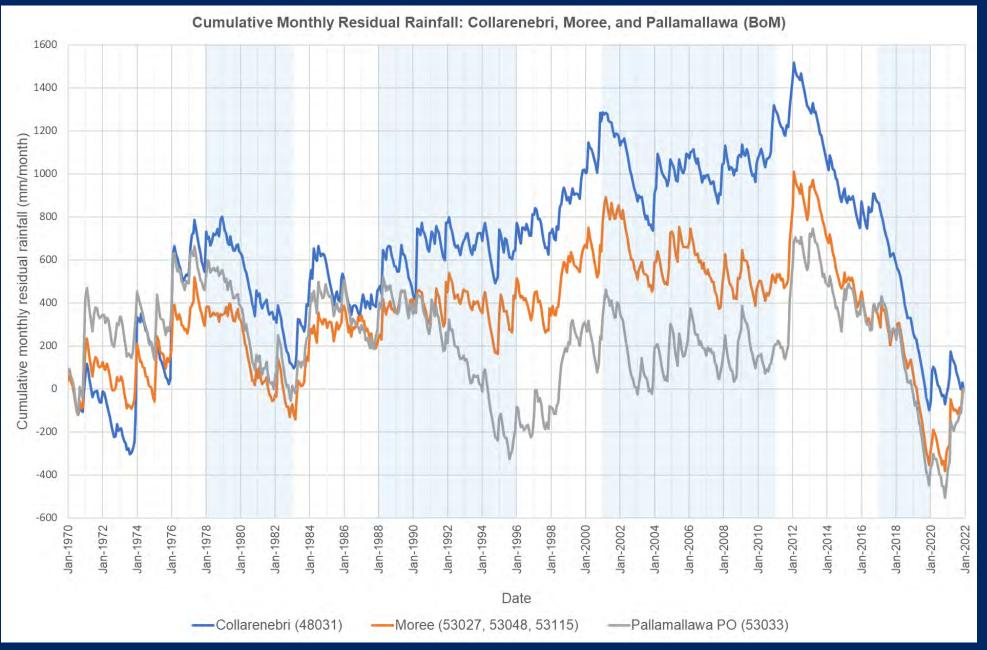






Department of Planning and Environment

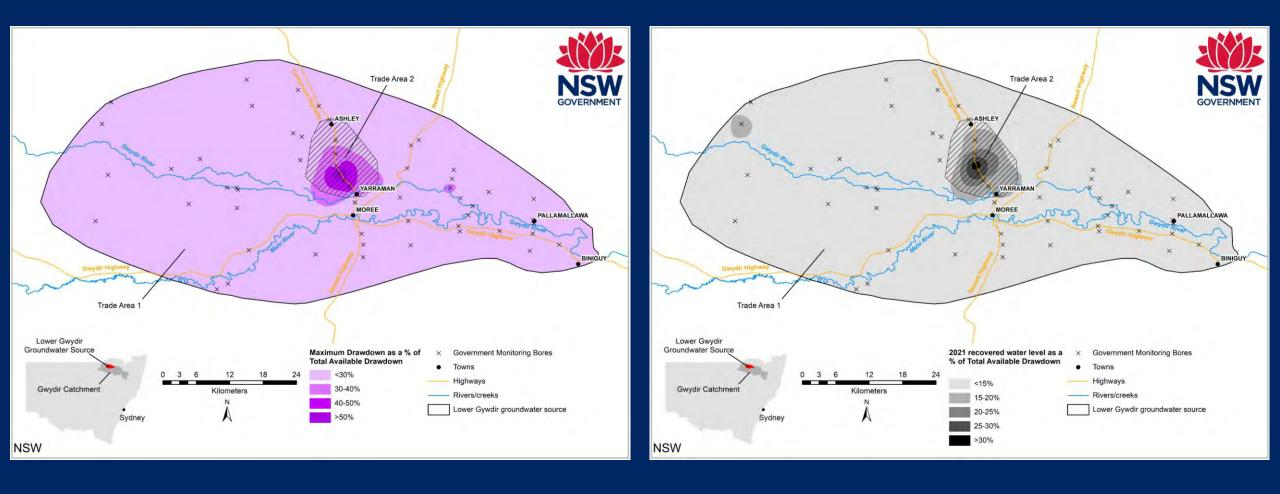
NSW GOVERNMENT



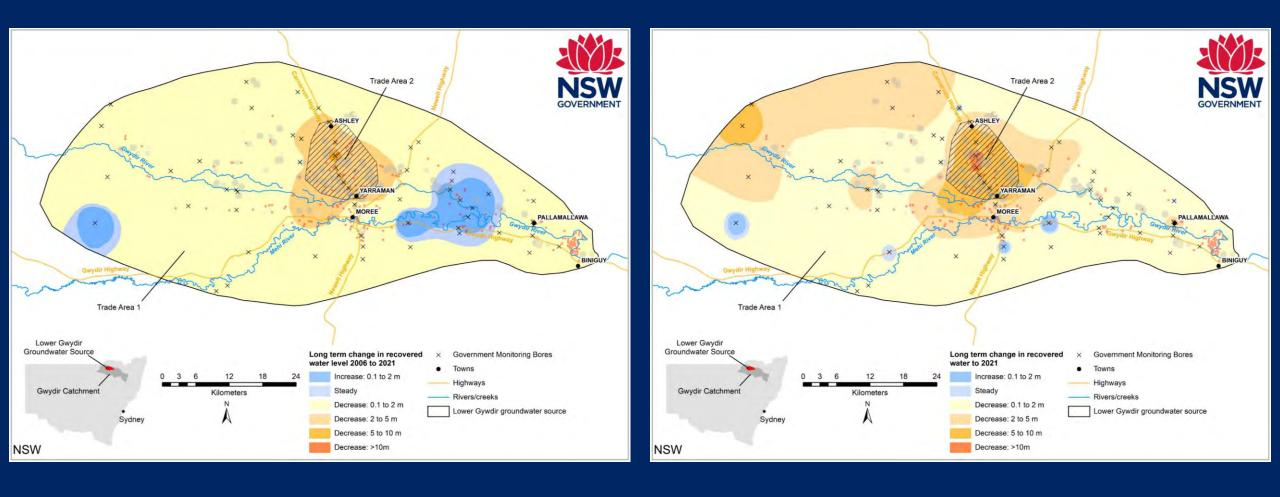
Department of Planning and Environment

NSW GOVERNMENT

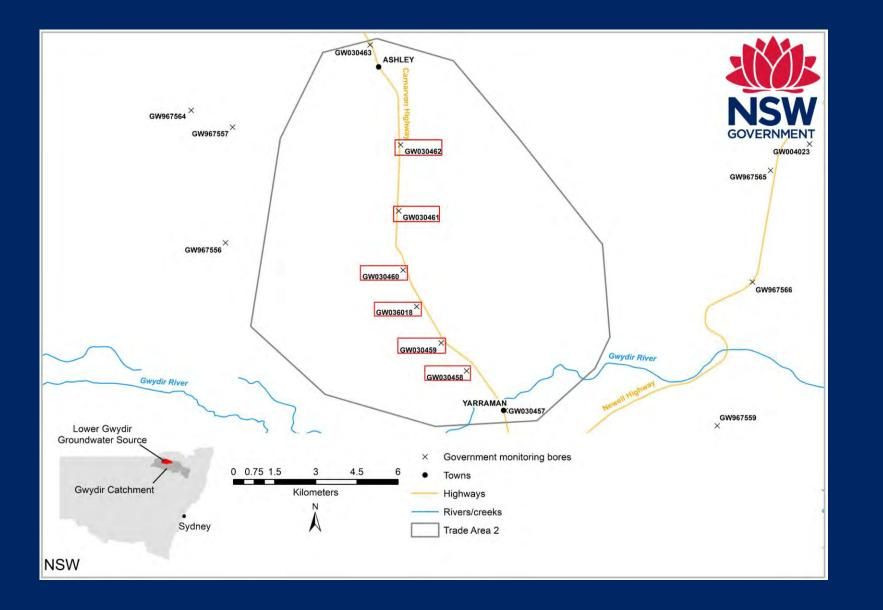




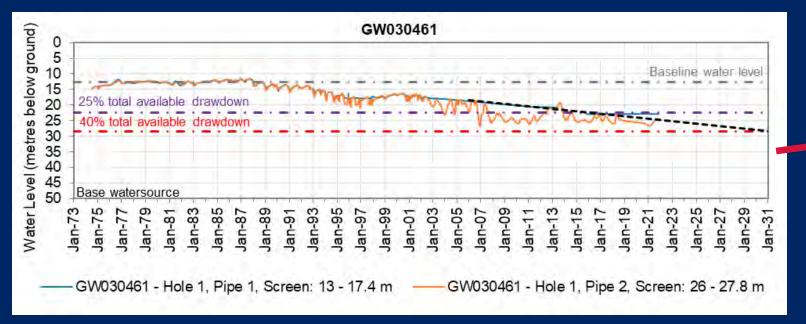


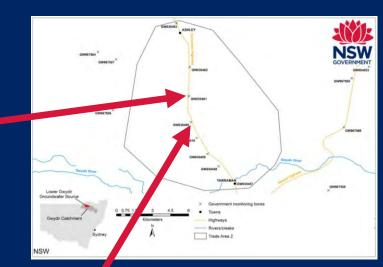




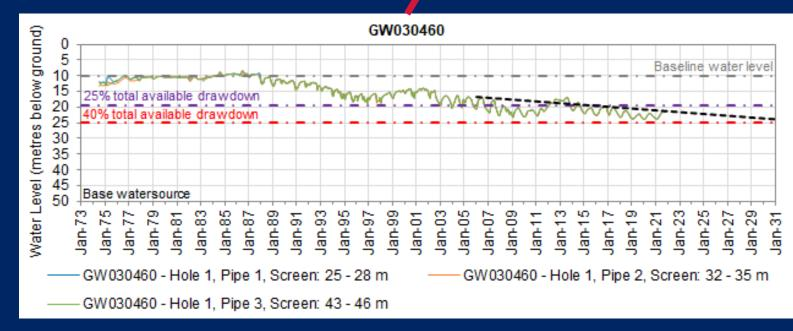


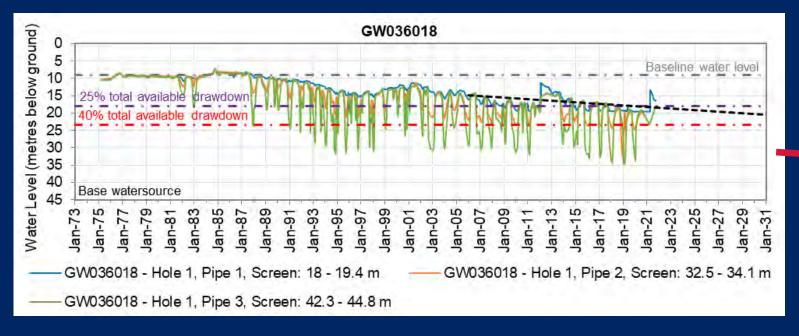
Trade Area 2

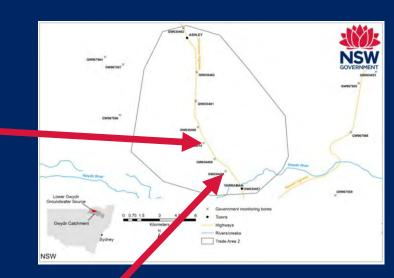




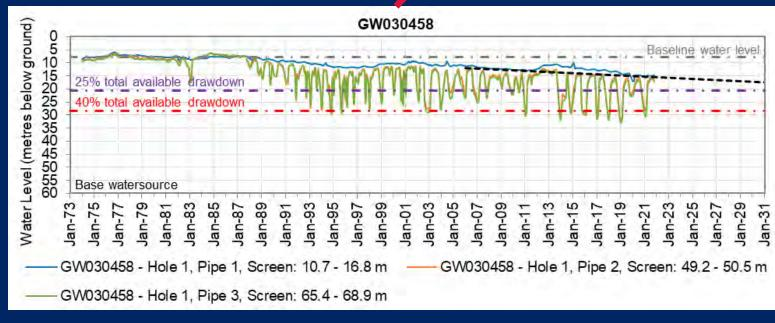
- Recovered water level currently below 25% baseline total available drawdown (TAD)
- Trend projections to potentially breach 40% baseline TAD within 10 years







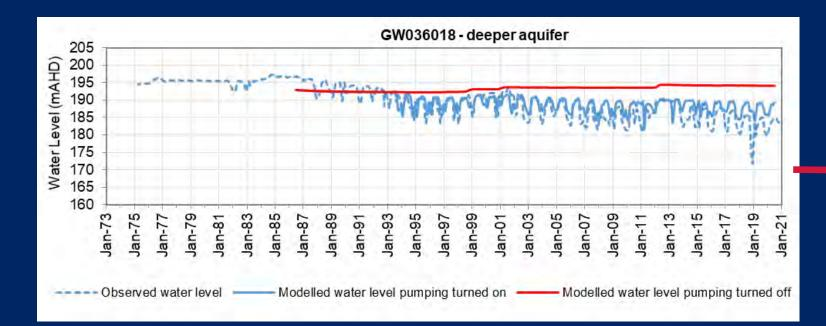
NSW GOVERNMENT

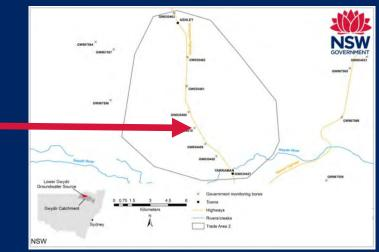


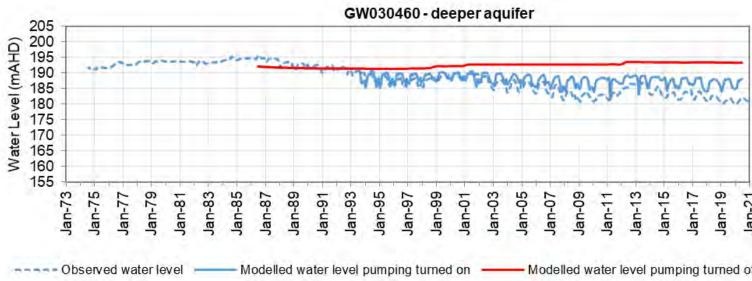


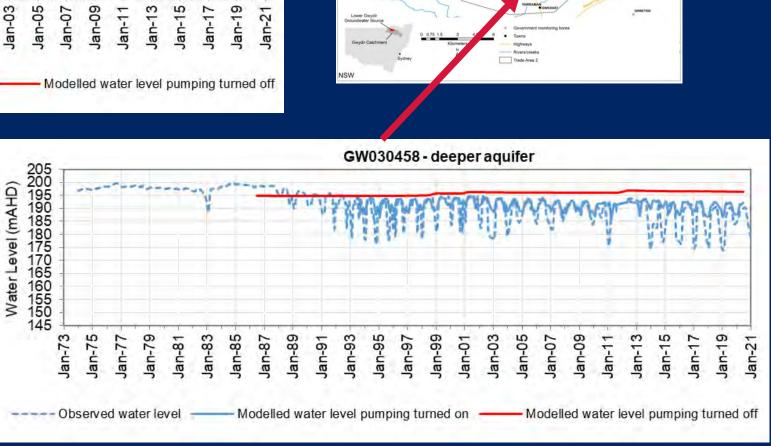
Model Scenarios

• Groundwater levels under historic extraction were compared to modelled predictions for the same period with no groundwater extraction









QW167558

Department of Planning and Environment

NSW

Summary - Water level review

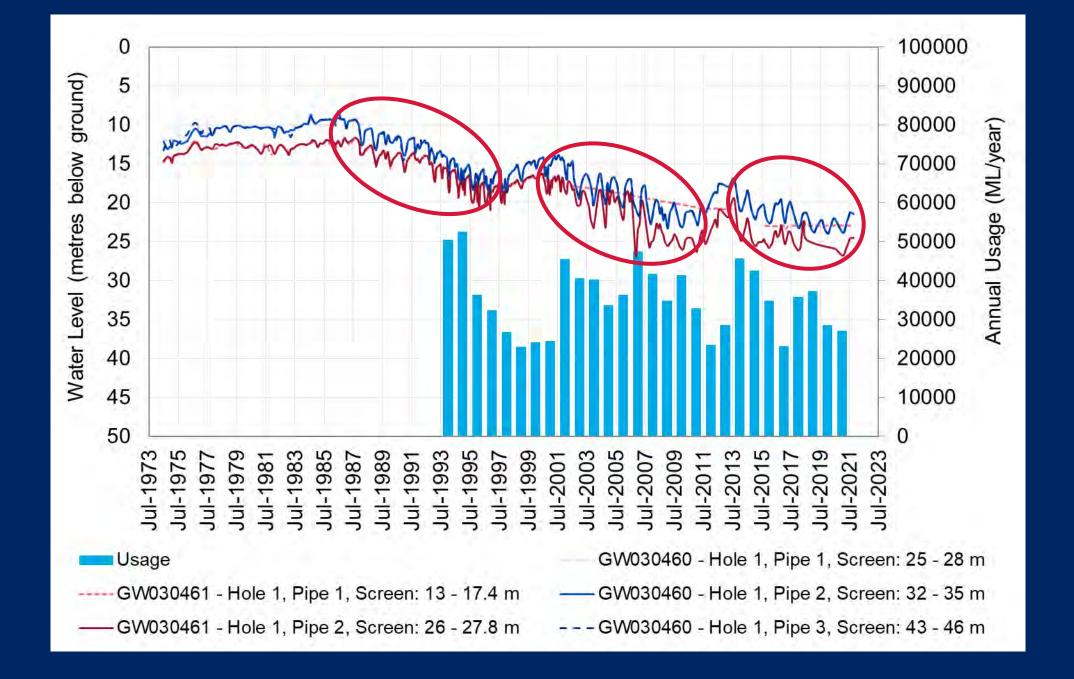
NSW GOVERNMENT

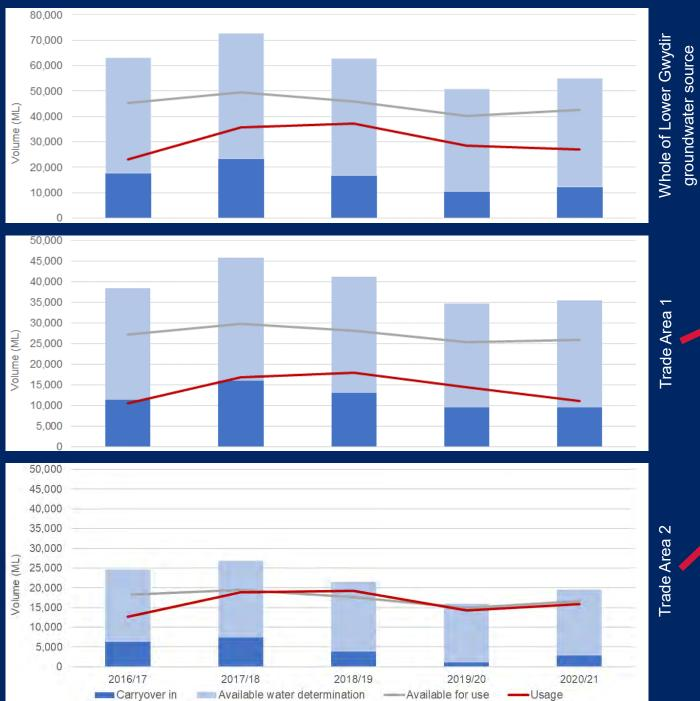
- Long-term overall decline in recovered water levels
- Recovered water level has dropped below the 25% total available drawdown threshold in Trade Area 2
- Modelling shows that the declining trend is mainly driven by groundwater extraction.

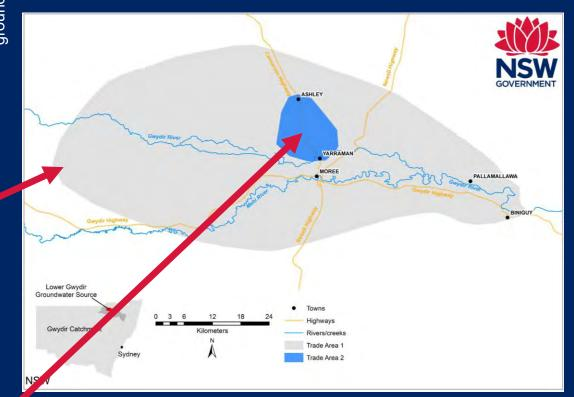


Water accounts and use review













Account, trade, and usage statistics (annual average from 2016-17 to 2020-21)

	All Lower Gwydir	Trade Area 1	Trade Area 2
Total licences	164	139	25
Total shares	32,712	18,333	13,839
Average Extraction (ML/year)	30,382	14,192	16,190
No. licences who temporary trade IN	23	17	6
Average Volume traded IN (71T) ML	8,875	4,636	4,239
Average volume pumped from accounts that traded IN (ML)	20,626	7,993	12,633

Trade direction statistics (annual average from 2016-17 to 2020-21)

	Number of Trades	% Trades	Volume (ML)	% Volume
Trade Area 1 to Trade Area 1	36	57	4,166	47
Trade Area 2 to Trade Area 1	6	8.8	470	5.3
Trade Area 1 to Trade Area 2	18	29	3,567	40
Trade Area 2 to Trade Area 2	4	5.7	672	7.6

Summary - Water account and extraction review



- Average extraction exceeds the total allocated shares in Trade Area 2.
- Approximately 30% of temporary trading (71T Dealings) occurs from Trade Area 1 to Trade Area 2. This accounts for approximately 40% of the total volume traded
- Around 53% of total usage in the Lower Gwydir is from Trade Area 2.



Management discussion



Examples of local water level management tools applied in NSW

- Trade management areas:
 - Lower Murrumbidgee Deep Groundwater Source local manage area under Section 71Z of the WMA 2000
 - Lower Namoi and Lower Gwydir groundwater sources operational rules
- Cease to pump conditions set to trigger levels in monitoring bores
 - Lower Macquarie Zone 4
- Section 324 Order
 - Upper Lachlan Groundwater Source Management Zone 1 order under Section 71Z and an order under Section 324 of the WMA 2000

Trade management rules



Current Lower Gwydir rules	State-wide rules
 Temporary trade (71T Dealing) is allowed: Into Trade Area 1, and Into and within Trade Area 2, but take limit + temporary Dealings capped to past maximum history of use. 	 Temporary trade (71T Dealing)* Automatic approval where: There is an extraction limit condition on the linked approval that applies to all bores. or The Access Licence is not linked to an Approval. Where automatic approval does not apply: You can trade in (cumulatively) ≤ 50% of buyers combined share component (capped at 1,000 ML). Once this threshold is reached all trades require a simple impact assessment and may be approved, given a lesser volume or refused depending on the outcome of this assessment.
All permanent type applications including new or additional bores and dealings (moving shares) require a full assessment.	*All permanent type applications including new or additional bores and dealings (moving shares) require a full assessment.

* Local management areas apply in some groundwater source that restrict where water can be traded to and from.



Temporary Trade (71T Dealing) analysis

Trade Area 2: annual volume temporary traded into licences under current rules and if state-wide rules had of been applied

Year	Current Rules	State-wide Rules
2016/2017	1,978	1,800
2017/2018	4,434	2,778
2018/2019	5,407	3,240
2019/2020	4,474	3,185
2020/2021	4,647	3,431



Questions / Discussion